

**TECT:** TSX-V

# **FLAT PROJECT, ALASKA**

**OVERVIEW** 

November 2022

## FORWARD LOOKING STATEMENT AND NATIONAL INSTRUMENT 43-101 COMPLIANCE



All statements in this presentation, other than statements of historical fact, are "forward-looking statements of historical fact, are "forward-looking information" with respect to Tectonic Metals Inc. (the "Company") within the meaning of applicable securities laws, including statements that address pro forma capitalization tables, the size and use of proceeds of any proposed financings, the discovery and development of gold deposits, potential size of a mineralized zone, potential expansion of mineralization and timing of exploration and development plans. Forward-looking information is often, but not always, identified by the use of words such as "seek", "anticipate", "planned", "expect", "project", "project", "protential", "targeting", "intends", "believe", and similar expressions, or describes a "goal", or variation of such words and phrases or state that certain actions, events or results "may", "should", "would", "would", "would", "would", "occur or be achieved. Forward-looking information is not a guarantee of future performance and is based upon a number of estimates and assumptions of management at the date the statements are made including, among others, assumptions regarding timing of exploration and development plans at the Company's mineral projects; timing and completion of proposed financings; timing and likelihood of deployment of additional drill rigs; successful delivery of results of metallurgical testing; the release of an initial resource report on any of our properties; assumptions about future prices of gold, copper, silver, and other metal prices; currency exchange rates and interest rates; metallurgical recoveries; favourable operating conditions; political stability; obtaining governmental approvals and financing on time; obtaining renewals for existing licences and permits and obtaining required licences and permits; labour stability; stability in market conditions; availability of equipment; accuracy of historical information; successful resolution of disputes and anticipated costs and expenditures. Many assumptions are based on factors and events that are not within the control of the Company and there is no assurance they will prove to be correct.

Such forward-looking information involves known and unknown risks, which may cause the actual results to be materially different from any future results expressed or implied by such forward-looking information, including, but not limited to, the cost, timing and success of exploration activities generally, including the development of new deposits; possible variations in grade or recovery rates; failure of equipment or processes to operate as anticipated; the failure of contracted parties to perform; uses of funds in general including future capital expenditures, exploration expenditures and other expenses for specific operations; the timing, timeline and possible outcome of permitting or license renewal applications; government regulation of exploration and mining operations; environmental risks; the uncertainty of negotiating with foreign governments; expropriation or nationalization of property without fair compensation; adverse determination or rulings by governmental authorities; delays in obtaining governmental approvals; possible claims against the Company; the impact of archaeological, cultural or environmental studies within property areas; title disputes or claims; limitations on insurance coverage; the interpretation and actual results of historical operators at certain of our exploration properties; changes in project parameters as plans continue to be refined; current economic conditions; future prices of commodities; and delays in obtaining financing. The Company's forward-looking information reflect the beliefs, opinions and projections on the date the statements are made. The Company assumes no obligation to update forward-looking information or beliefs, opinions, projections, or other factors, should they change, except as required by law.

The Company has implemented a rigorous Quality Assurance / Quality Control (QA/QC) program to ensure best practices in sampling and analysis of RAB drill, soil, rock, and stream sediment samples. All assays are performed by Bureau Veritas Commodities Canada Ltd., with sample preparation carried out at the BV facilities in Fairbanks, AK, USA. Assays are completed at either the Fairbanks laboratory or the Vancouver laboratory.

All soil and stream samples at the Tibbs, Seventymile, and Northway properties were prepared using procedure SS80 (dry at 60 C and sieve 100g at -80 mesh) and analysed by method FA430 (30g fire assay with AAS finish) and MA300 (0.25g, multi acid digestion and ICP-ES analysis). All RAB drill, rock, trench, and pan concentrate samples at the Tibbs, Seventymile, and Northway properties were prepared using procedure PRP70-250 (crush, split, and pulverise 250g to 200 mesh) and analyzed by method FA430 and MA300. All samples containing >10 g/t Au were reanalyzed using method FA530 (30g Fire Assay with gravimetric finish).

The Company makes no representation or warranty regarding the accuracy or completeness of any historical data from prior exploration undertaken by others other than the company and has not taken any steps to verify, the adequacy, accuracy or completeness of the information provided herein and, under no circumstances, will be liable for any inaccuracies or omissions in any such information or data, any delays or errors in the transmission thereof, or any loss or direct, incidental, special or consequential damages caused by reliance on this information or the risks arising from the stock market.

The Qualified Person has reviewed and verified the data collected by the Company. For samples collected at the Tibbs, Seventymile, and Northway properties, QAQC samples were inserted into the sample submittals at a rate of approximately 1 QAQC sample per 10 assay samples (approximately 10%). Standards were inserted at a rate of approximately 8 standard samples per 100 assay samples (2%). For Rotary Air Blast ("RAB") drilling, field duplicate samples are systematically collected at a rate of 3 duplicates per 100 assay samples (3%). A selection of standards were used which are commercially available from a reputable vendor (OREAS and Rocklabs). All standards ultimately returned acceptable values (within approximately 15% of the expected value, or approximately one standard deviation). Those standard deviation). Those standard samples which returned suspect values were re-run at the companies request. Blank samples consisted of Browns Hill Quarry basalt, an unmineralized Quaternary basalt flow from the Fairbanks Mining District, Alaska.

Peter Kleespies, M.Sc., P.Geo., Vice President Exploration of Tectonic Metals Inc. and Qualified Person under National Instrument 43-101 ("NI 43-101"), has reviewed and approved the contents of this presentation.

Prospective investors should not construe the contents of this presentation as legal, tax, investment, accounting or other advice. Prospective investors are urged to consult with their own advisors with respect to legal, tax, regulatory, financial, accounting and other such matters relating to their investment in the Company.

The Company securities have not been approved or disapproved by the U.S. Securities and Exchange Commission or by any state, provincial or other securities regulatory authority, nor has the U.S. Securities and Exchange Commission or any state, provincial or other securities regulatory authority passed on the accuracy or adequacy of this presentation. Any representation to the contrary is a criminal offense.

The Company is incorporated under the laws of British Columbia, Canada. Many of the Company's assets are located outside the United States and most or all of its directors and officers are residents of countries other than the United States. As a result, it may be difficult for investors in the United States to effect service of process within the United States upon the Company or such directors and officers, or to realize in the United States upon judgments of courts of the United States predicated upon civil liability of the Company and its directors and officers under the United States federal securities laws.

## TECTONIC

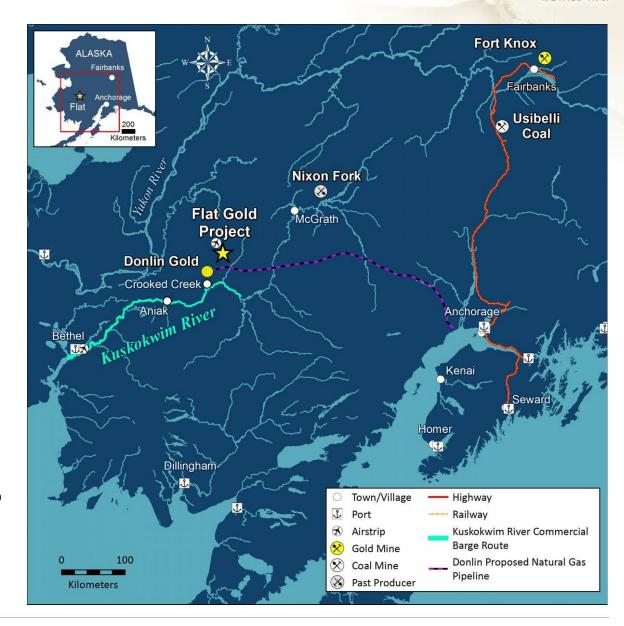
#### **LOCATION**

#### Project

- Intrusion Hosted Gold Project Iditarod Mining District
- Tectonic-Doyon Exploration, ESG and Production Lease Agreement
- 92,160 acres property

#### Location

- o 130 km southwest of McGrath, 470 km northwest of Anchorage
- 40 km north of the Donlin Gold Project
- Kuskokwim Mountains; simple terrain
- Significant Historic Placer Production
- Existing and nearby local infrastructure
  - o On-site 4,100 ft Flat airstrip, Hercules (45,000 lbs payload) capable
  - Road access from airstrip to mineralized zones
  - Kuskokwim River commercial barge access (6 months), ~50 km trail to Flat from Crooked Creek



## **FLAT GOLD**

#### **EXISTING INFRASTRUCTURE**

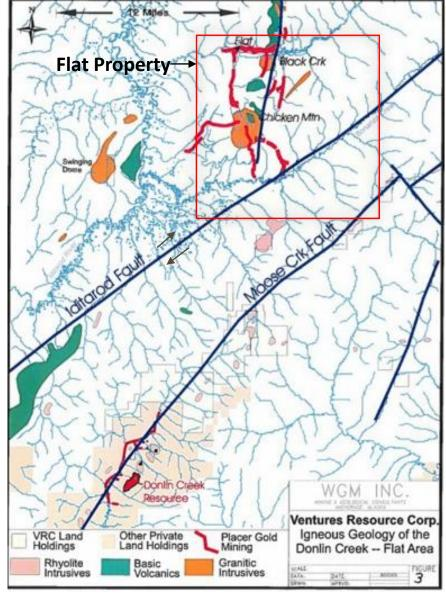




#### **REGIONAL SETTING**

- Gold bearing Late Cretaceous to Early Tertiary Volcano-Intrusive Complexes emplaced within Cretaceous Kuskokwim sediments
- Iditarod Nixon Fork Fault Major Structural Feature
  - Significant right lateral strike slip component, dip slip component north side up?
  - Marks boundary between, zoned multiphase granitic to monzonitic intrusions to north from hypabyssal rhyolitic intrusions to south
  - Bisects Kuskokwim package into 2 distinct stratigraphic-structural domains;
  - shallowing upward marine shale-sandstone to north broad open NE folds
  - undifferentiated turbidites to south doubly folded anticlinessynclines
  - Fault and splays control on emplacement of intrusions





#### **PROPERTY GEOLOGY**

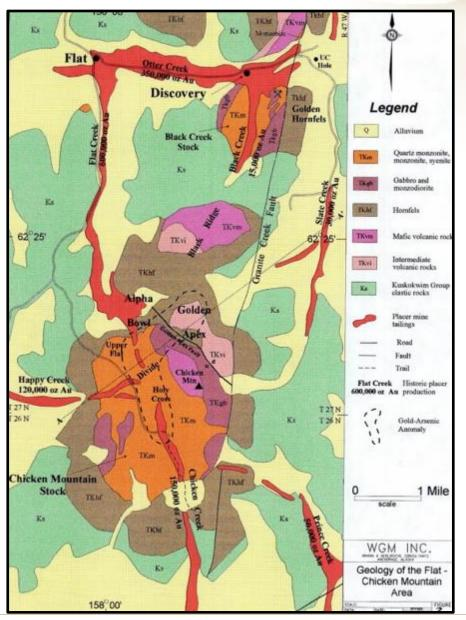
### NNE Trending Monzonitic Volcano-Plutonic Complexes

- Intruded into Kuskokwim sediments, hornfelsed margins
- Structural control of emplacement along NE trending Granite Creek fault
- Intrusions zoned gabbro monzonite leucocratic quartz monzonite
- Calc-alkalic to alkaline igneous suite
- Late Cretaceous Early Tertiary age
- Volcano-plutonic complex appears to be exposed at several structural or erosional levels across property

#### **Gold Mineralization**

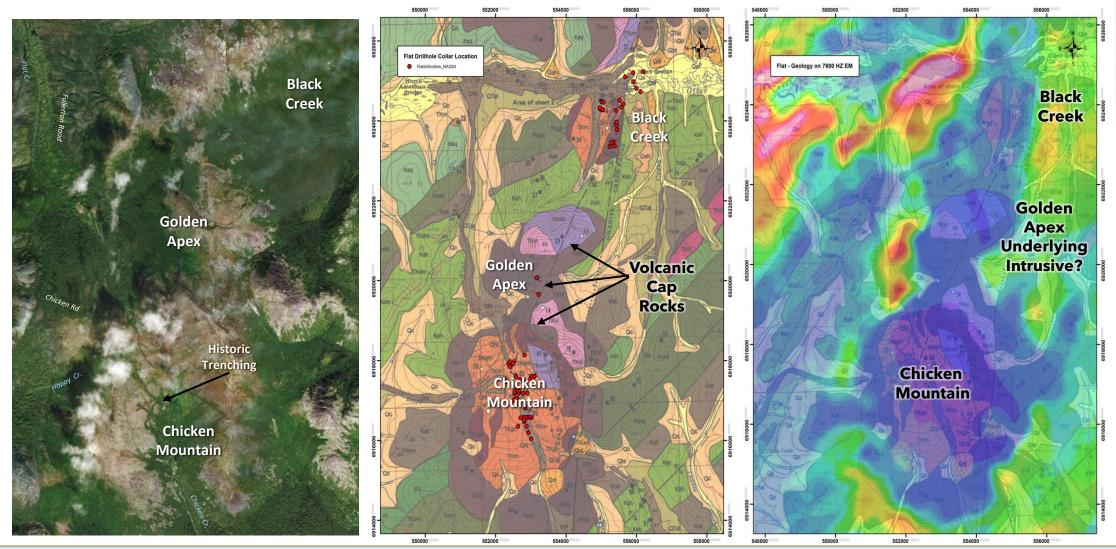
- Placer gold produced from creeks draining Chicken Mountain and **Black Creek Stocks**
- Intrusion hosted gold mineralization Chicken Mountain and Black Creek stocks
- Contact related mineralization hosted by hornfelsed rocks adjacent to the stocks: lateral - Golden Horn







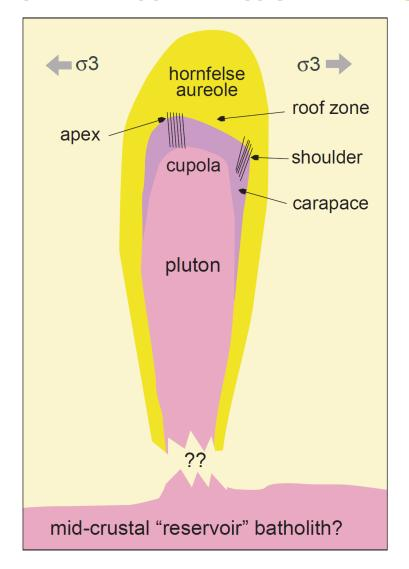
## GOLDEN APEX: BURIED INTRUSIVE UNDER VOLCANIC CAP ROCKS? POTENTIAL FOR ANOTHER CHICKEN MOUNTAIN

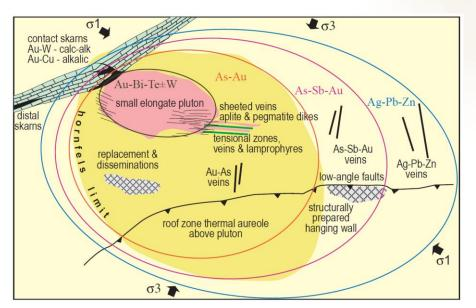


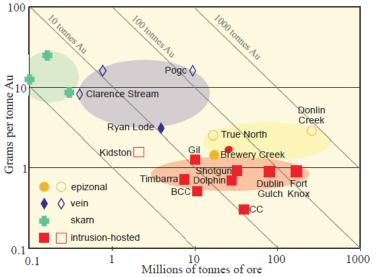
Comparison of aerial imagery (left), surficial geology (middle) and 7600 Hz EM data (right, with geology transparency)



#### EXPLORATION MODEL - REDUCED INTRUSION RELATED GOLD - HART 2007



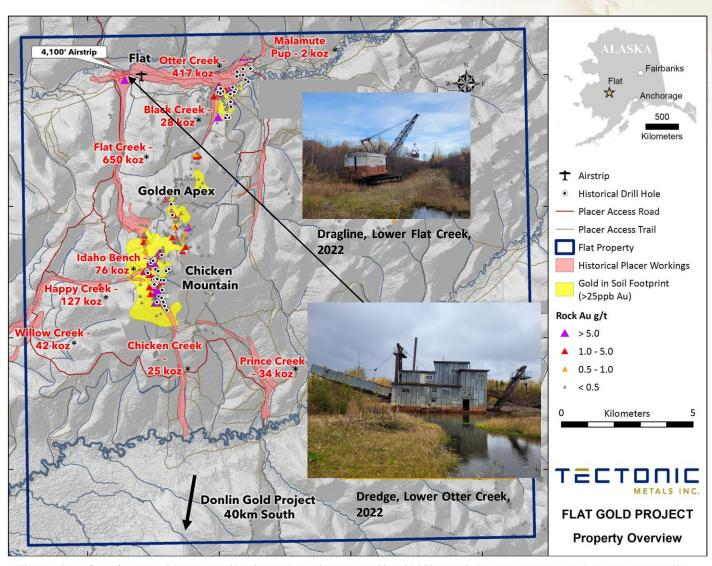




## TECTONIC

#### PLACER PRODUCTION

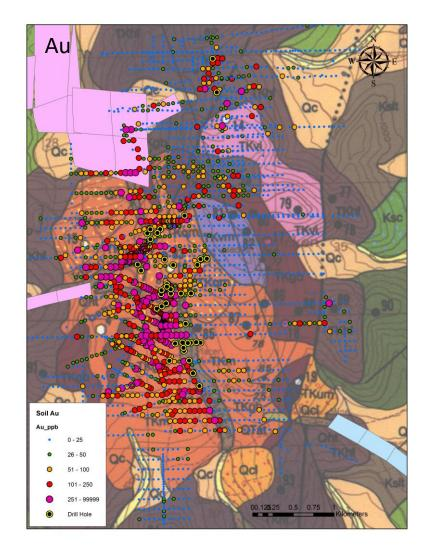
- Placer Gold Discovered 1908 in Otter Creek
- Stream gravels and residual placers mined
- Placer Production of > 1,400,000\* ounces gold to present day
- Three dredges operated 1912 1966 accounting for ~40% of total production

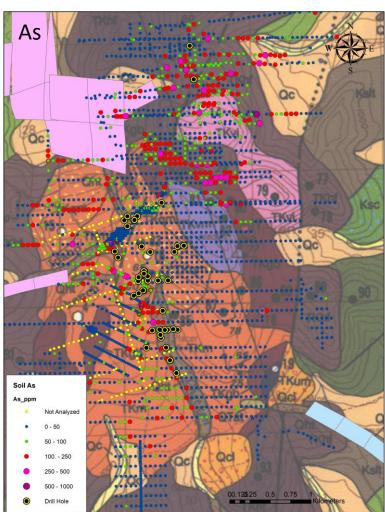


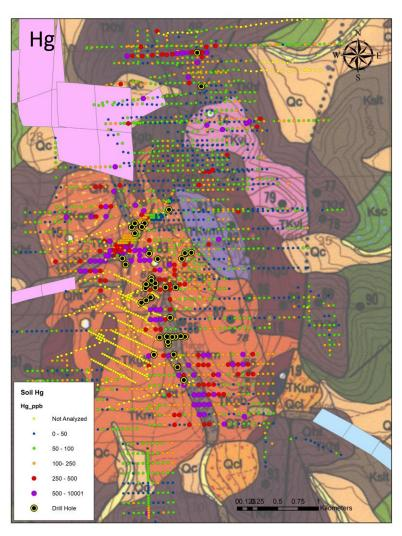
\* Placer production figures from "Mineral Occurrence and Development Potential Report, Locatable and Salable Minerals, Bering Sea-Western Interior Resource Management Plan, BLM-Alaska Technical Report 60", prepared by the U.S. Department of the Interior, Bureau of Land Management, November 2010"

## TECTONIC

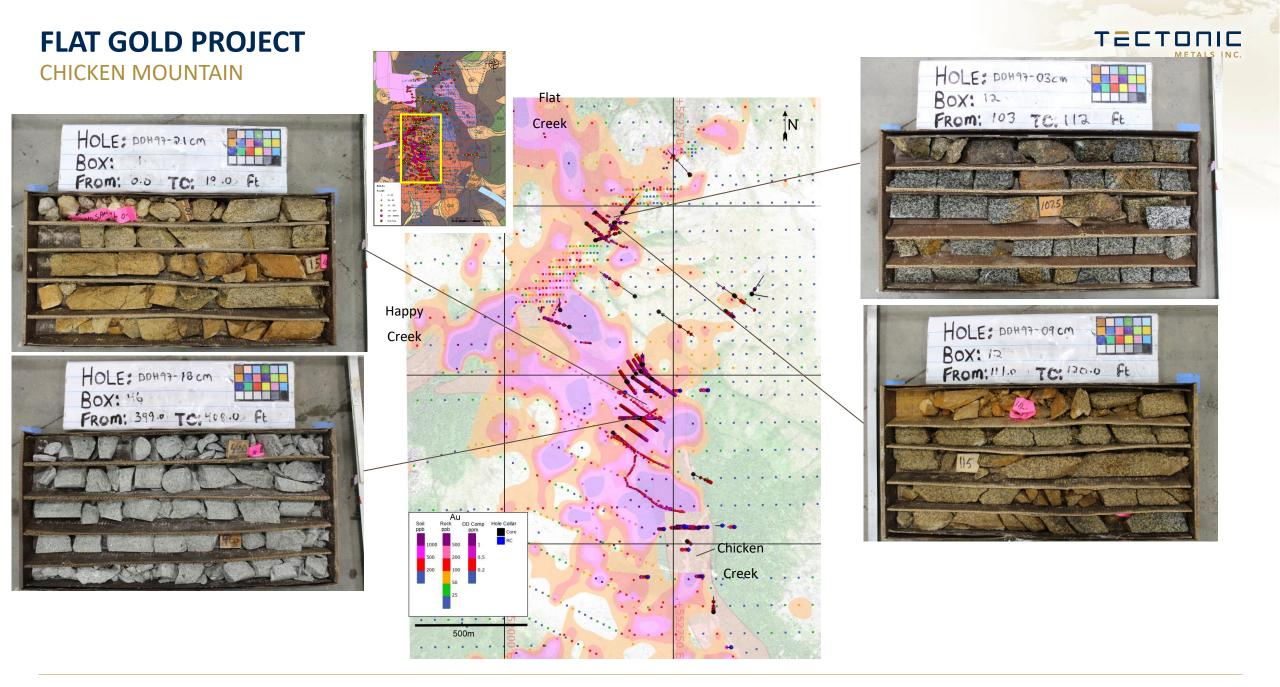
CHICKEN MTN - GOLDEN APEX - SOIL - Au, As, Hg







Geology from Bundtzen et al 1992



## TECTOR

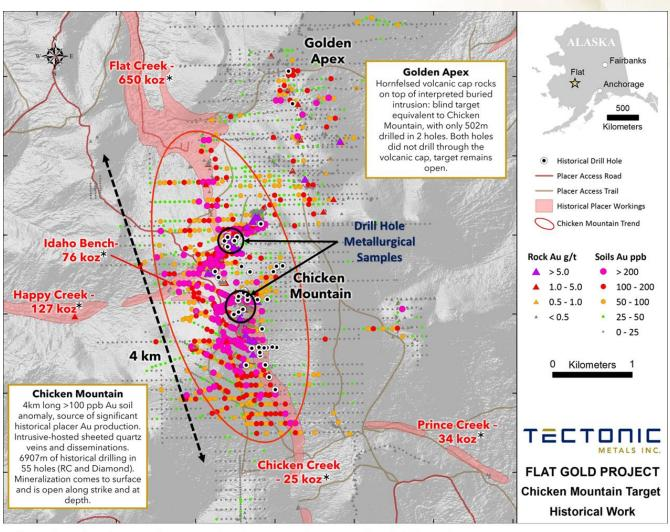
### **Targets**

#### **Chicken Mountain**

- Resource assessment target
- Robust 4km long >200 ppb gold-in-soil anomaly (Open)
- 55 historic drill holes (6,907m)
- Drilled mineralization begins at surface, limits to mineralization not defined – laterally and to depth
- Average drill depth 100m
  - Maximum vertical depth drill tested: 200m and fully open
- Little to no overburden

#### **Golden Apex**

- Blind exploration target
- Hornfelsed rocks overlying buried intrusion, distal geochemical signature?
- Intact mineralized system?
- 502m drilled in 2 holes, did not drill through cap rocks, target remains largely untested



<sup>\*</sup> Placer production figures from "Mineral Occurrence and Development Potential Report, Locatable and Salable Minerals, Bering Sea-Western Interior Resource Management Plan, BLM-Alaska Technical Report 60", prepared by the U.S. Department of the Interior, Bureau of Land Management, November 2010"



## THANK YOU





**TECT**: TSX-V

**TETOF**: OTCQB

## Website

www.tectonicmetals.com

### **Email**

info@tectonicmetals.com

## **Toll-free**

1.888.685.8558